
## Streetscaping & Beautification of Streets in Delhi

Ring Road - Nigambodh Ghat to Magazine Road Intersection Tender Drawings December 2016



4 Windmill Place, Apa Neger Ville New Dethi 1100047 India 91-11-26503741/3859 91-11-98 design@apaneger.com www.gode.im

	Streetscaping of Delhi Roads	
	Table of Contents	
	Outer Ring Road- Nigambodh Ghat to Magazine R	Road
S.No.	Description	Drawing No.
1	Key Plan	RR-101-1/27
2	Sections	
	Section AA'	RR-102-1/6
	Section BB'	RR-102-2/6
	Section CC'	RR-102-3/6
	Section DD'	RR-102-4/6
	Section EE'	RR-102-5/6
	Section FF'	RR-102-6/6
3	Plans	
	Hanuman Temple Junction	RR-101-1/27
	ISBT Junction	RR-101-9/27
	Near Ladakh Buddhist Vihar	RR-101-11/27
	Mahatma Gandhi Marg Junction	RR-101-15/27
	Majnu ka tila Gurudwara Junction	RR-101-24/27
	Magazine Road Junction	RR-101-27/27



	1330E3	This drawing is the property of	CLIENT	ARCHITECT	PROJECT
Date	Descriptions	Pradeep Sachdeva Design		PRADEEP SACHDEVA DESIGN ASSOCIATES	STREET SCAPING
		Associates and may not be used without written consent.	Public Works	4.Windmill Place, Avanagar Village, New Delhi 110047	OF DELHI ROADS-
		Do not scale off this drawing,	Department, GNCTD.		
		use figured dimensions only.			NIGAMBODH GHAT TO
		Verify all dimensions at site		e mail : design@ayanagar.com	MAGAZINE ROAD

LEGEI	ND
Description	Symbol
Proposed Trees	$\bigcirc$
xisting Trees	OBB
emple	É.
.amp Post	<b>□ ● □</b>
lan Hole	$\otimes$
elephone Pole	TP
lectric Pole	●EP
Red Light	
ligh Lamp Pole	X
Sign Board	<u></u>
IT- Tower	
ransformer	
Parklets	
RING ROAD- NIGAMBODH MAGAZINE ROAD	DWG NO. RR-101-1/27
	SHEET NO. 1
	I

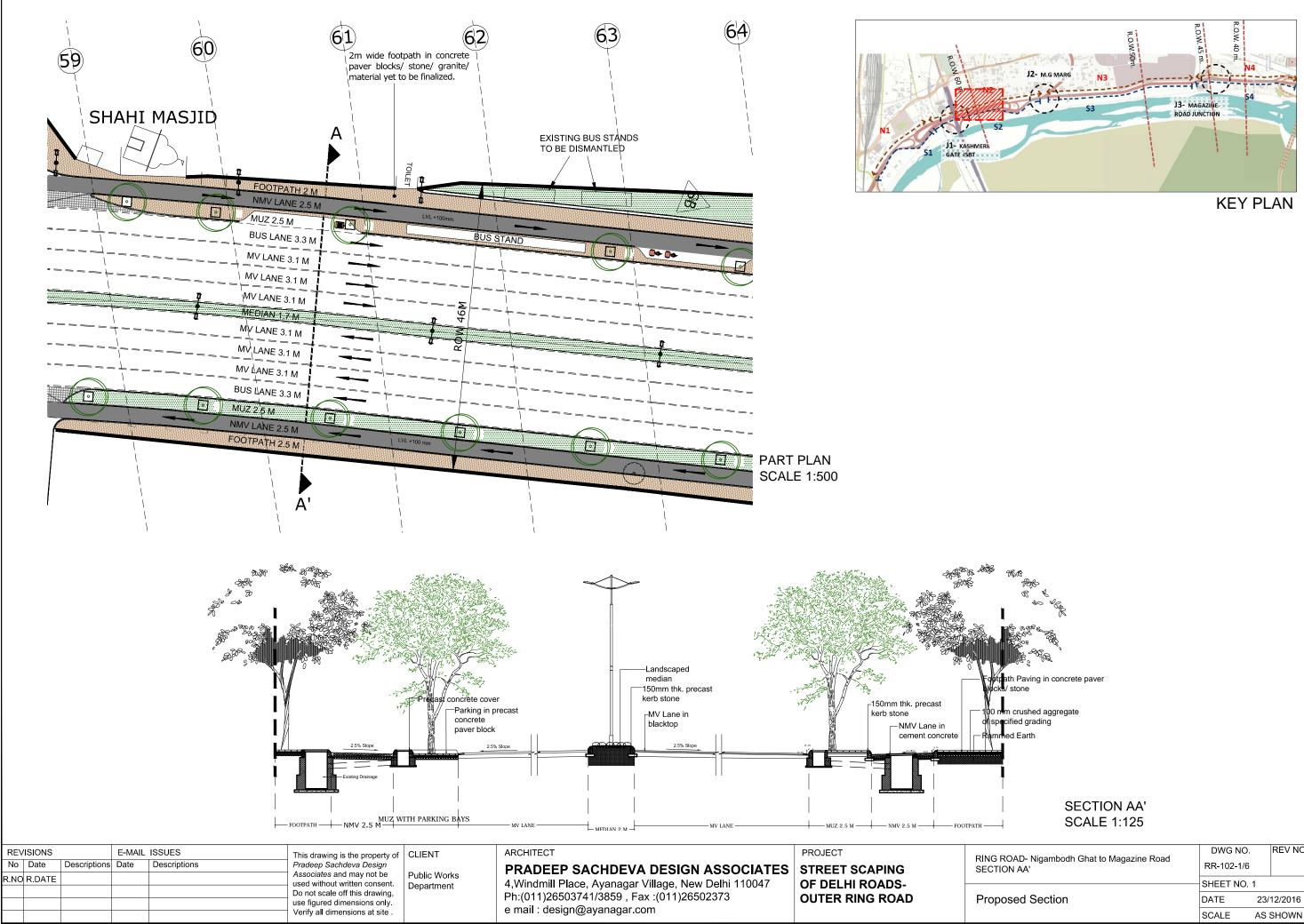
DATE

SCALE

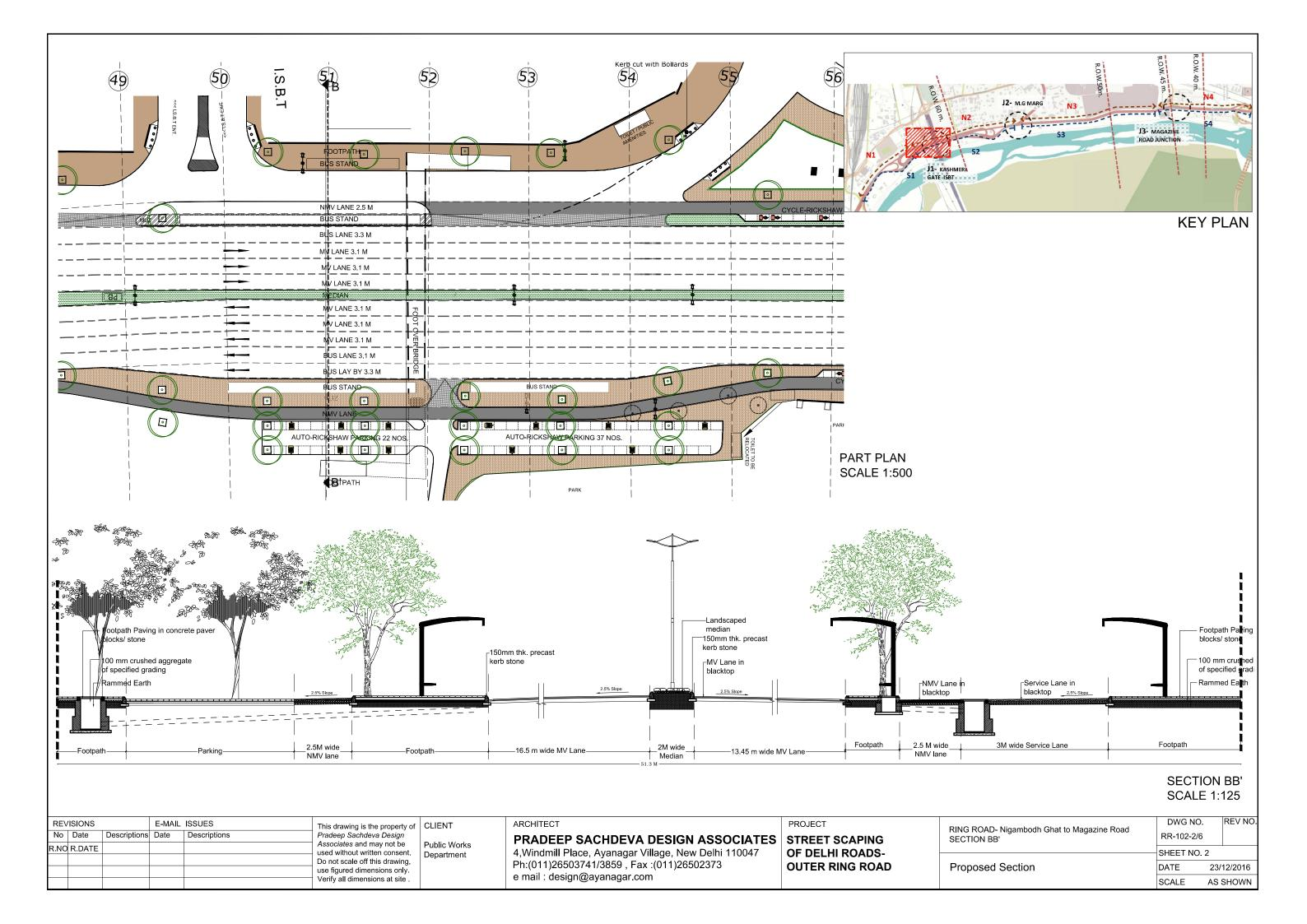
23/12/2016

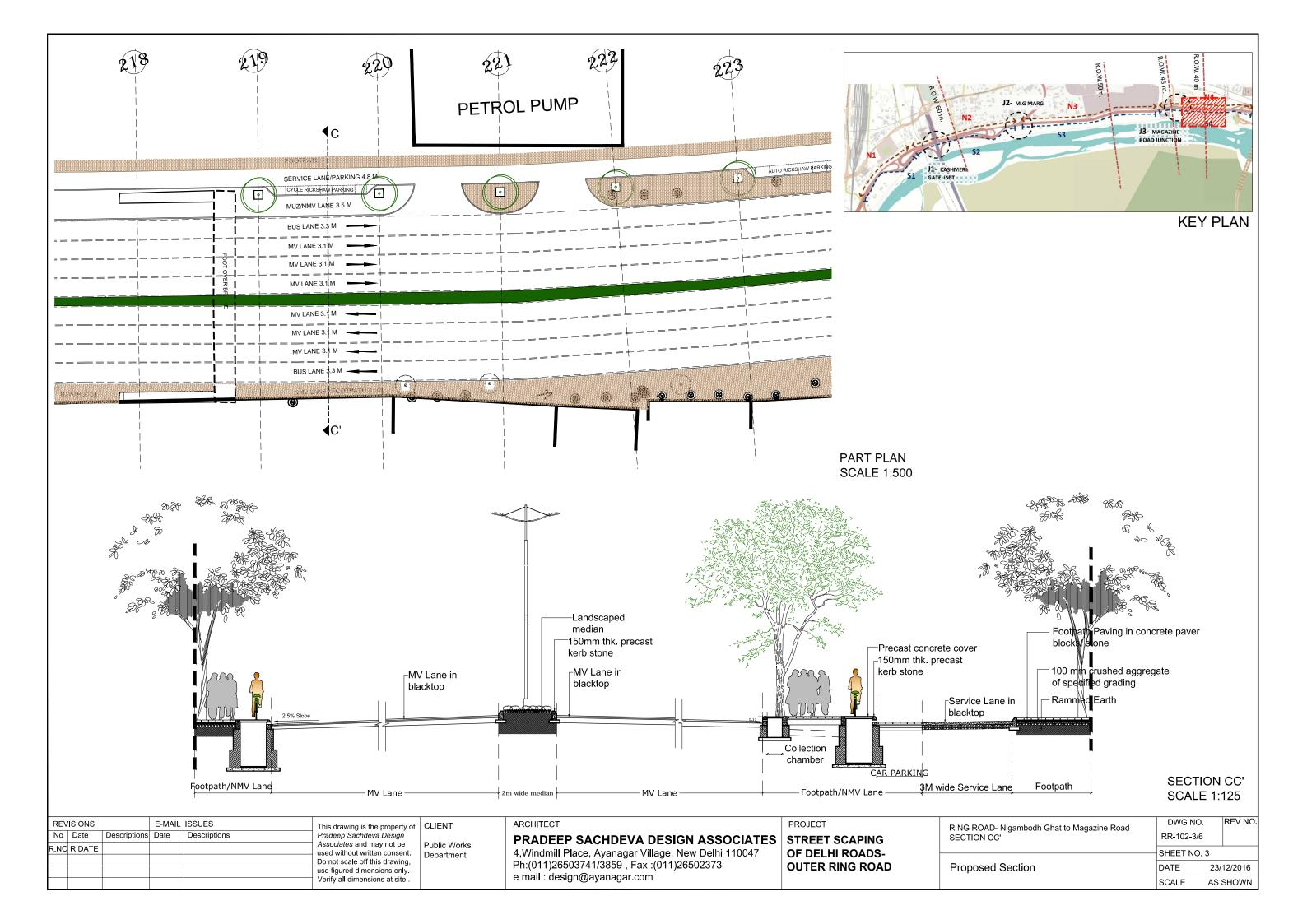
N.T.S.

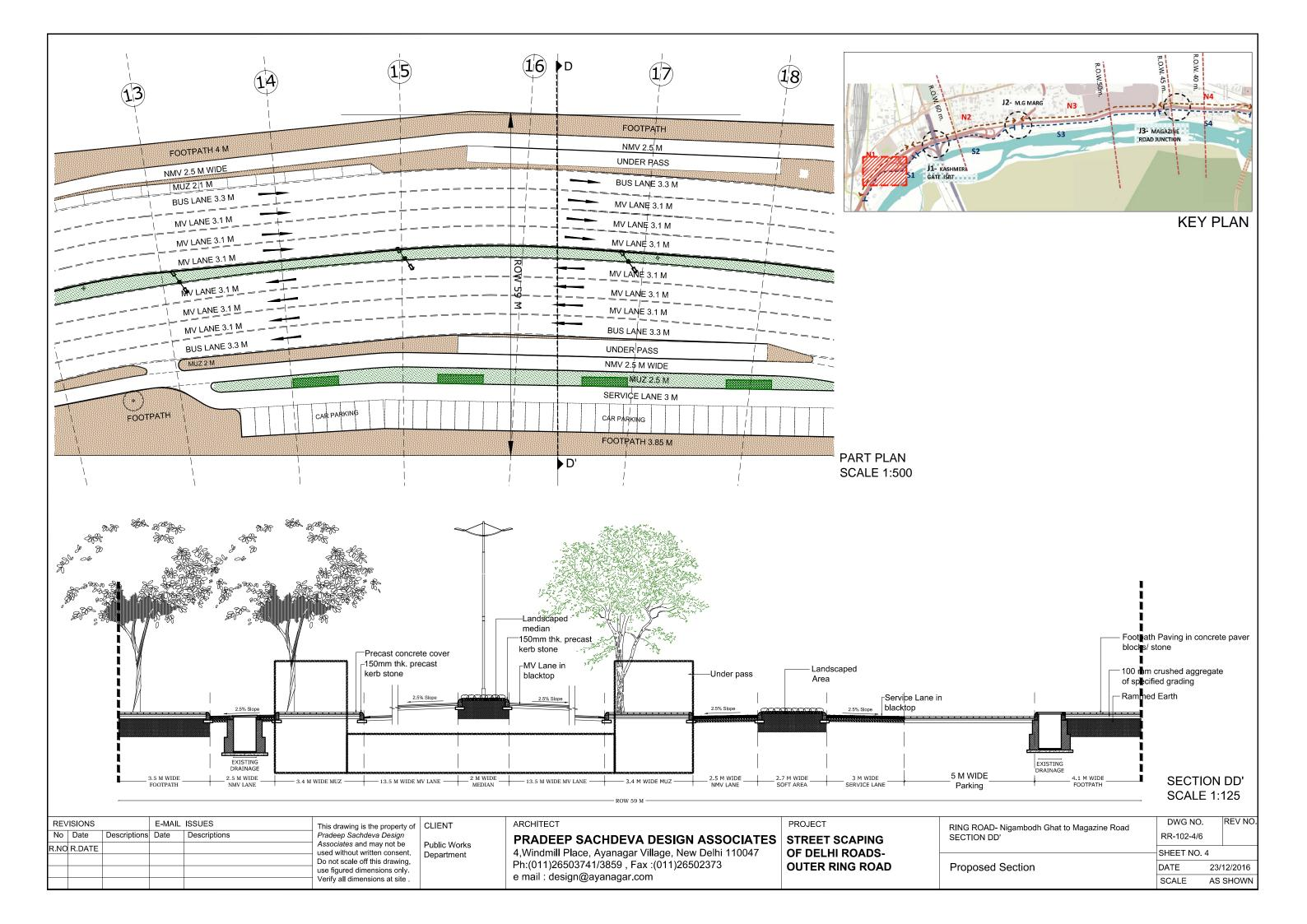
Key Plan

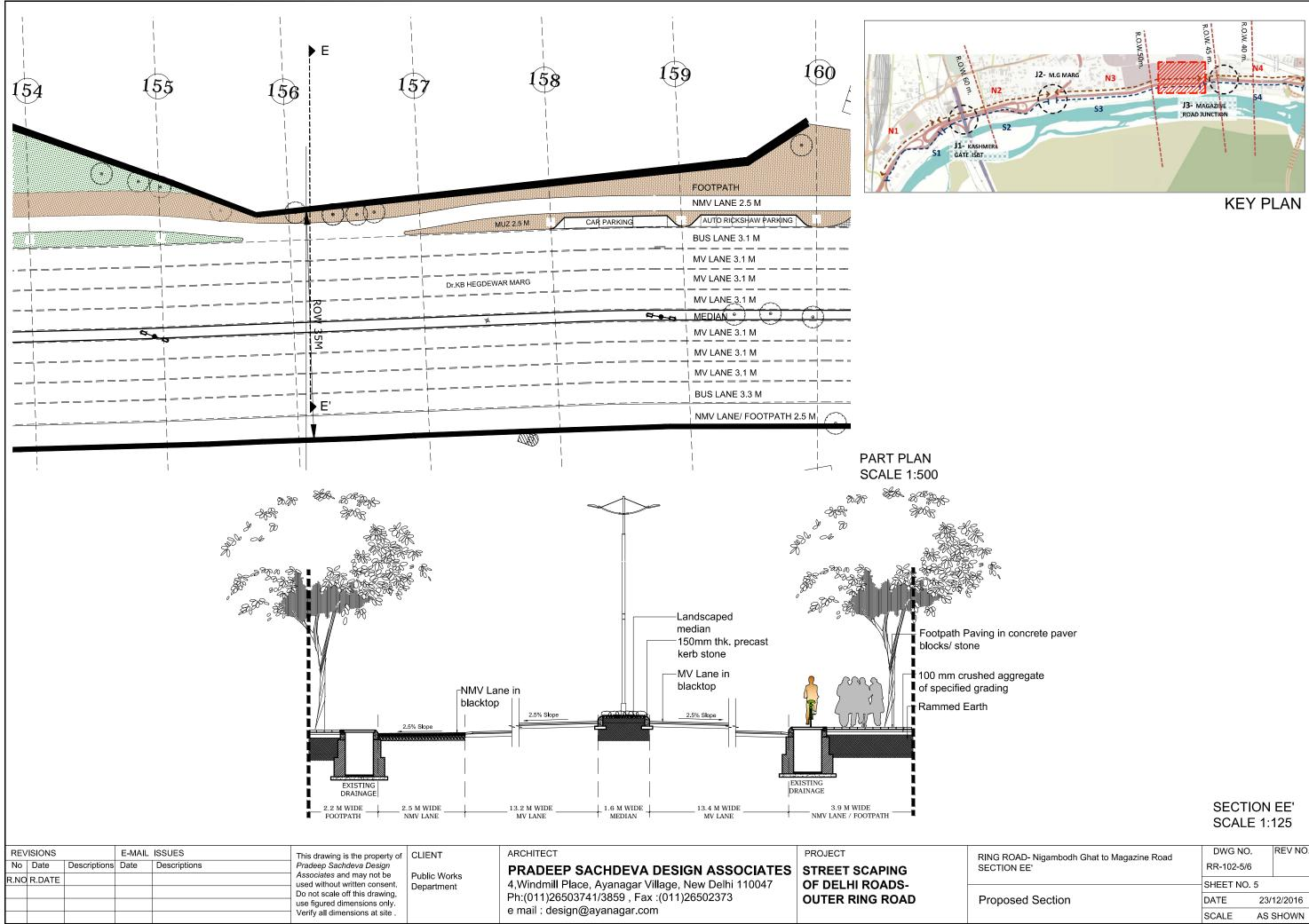


D. Nigembodh Chet to Megazine Bood	DWG NO.	REV NO.
D- Nigambodh Ghat to Magazine Road AA'	RR-102-1/6	
	SHEET NO. 1	
ed Section	DATE 23/	12/2016
	SCALE AS	SHOWN

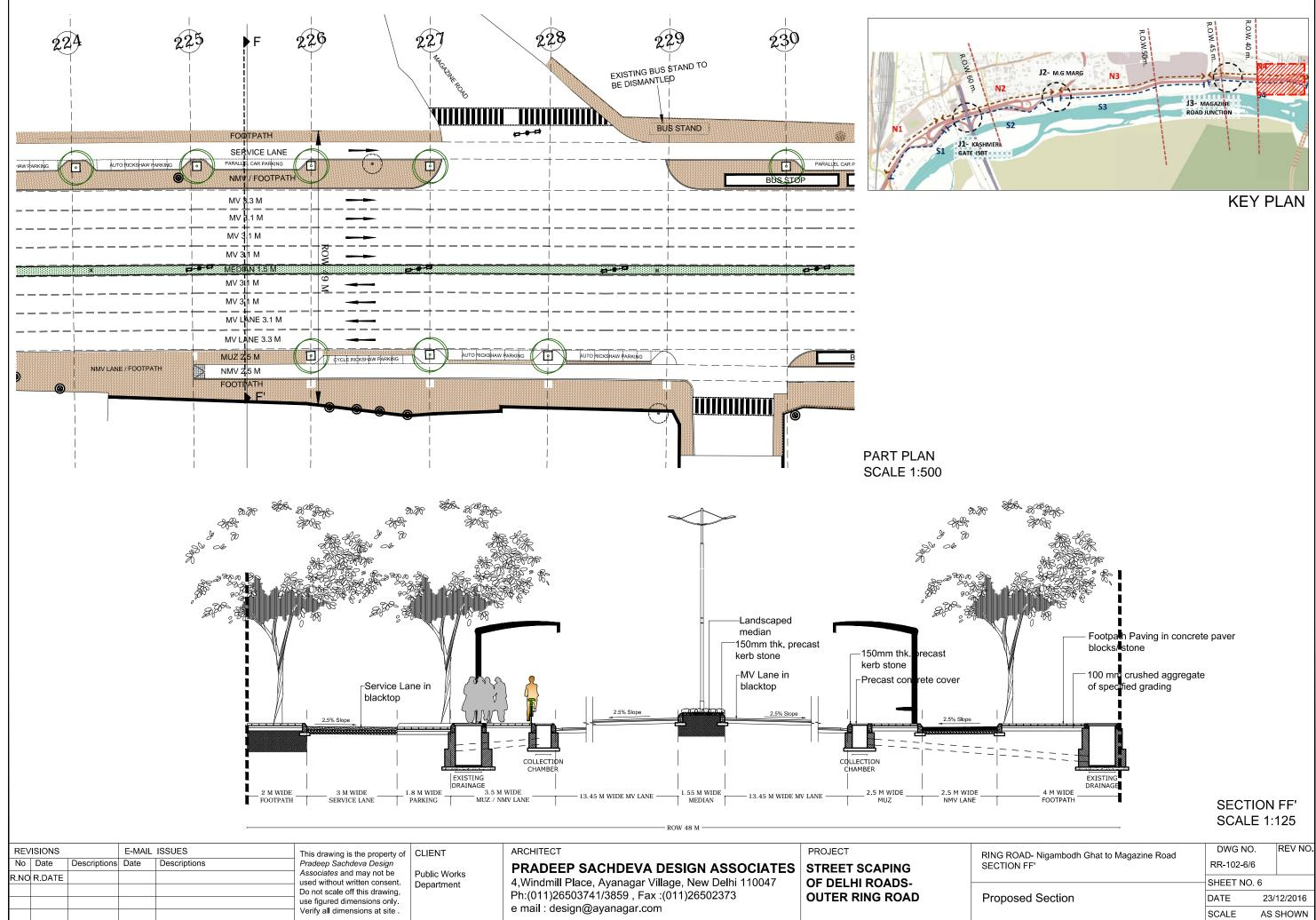


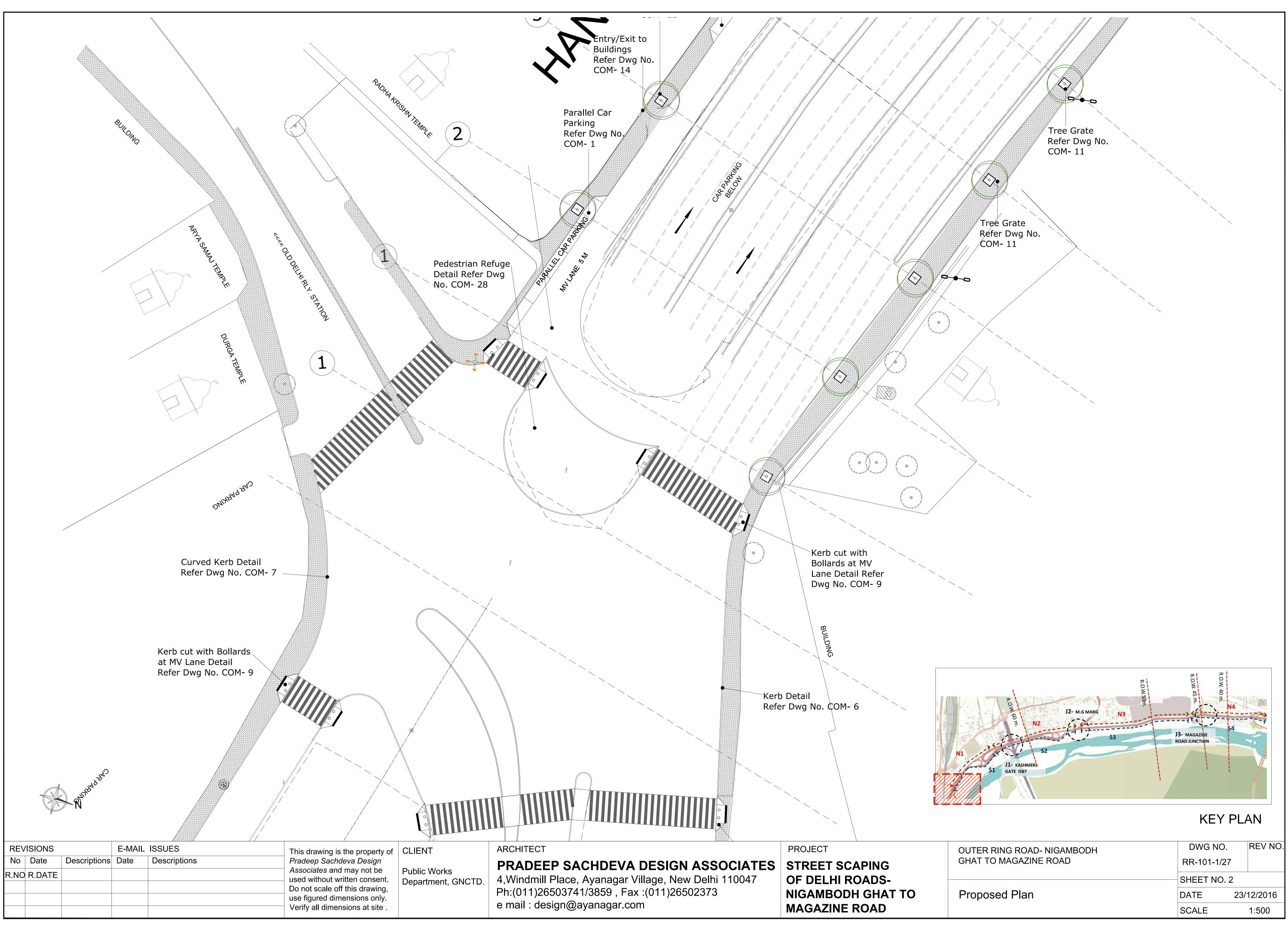




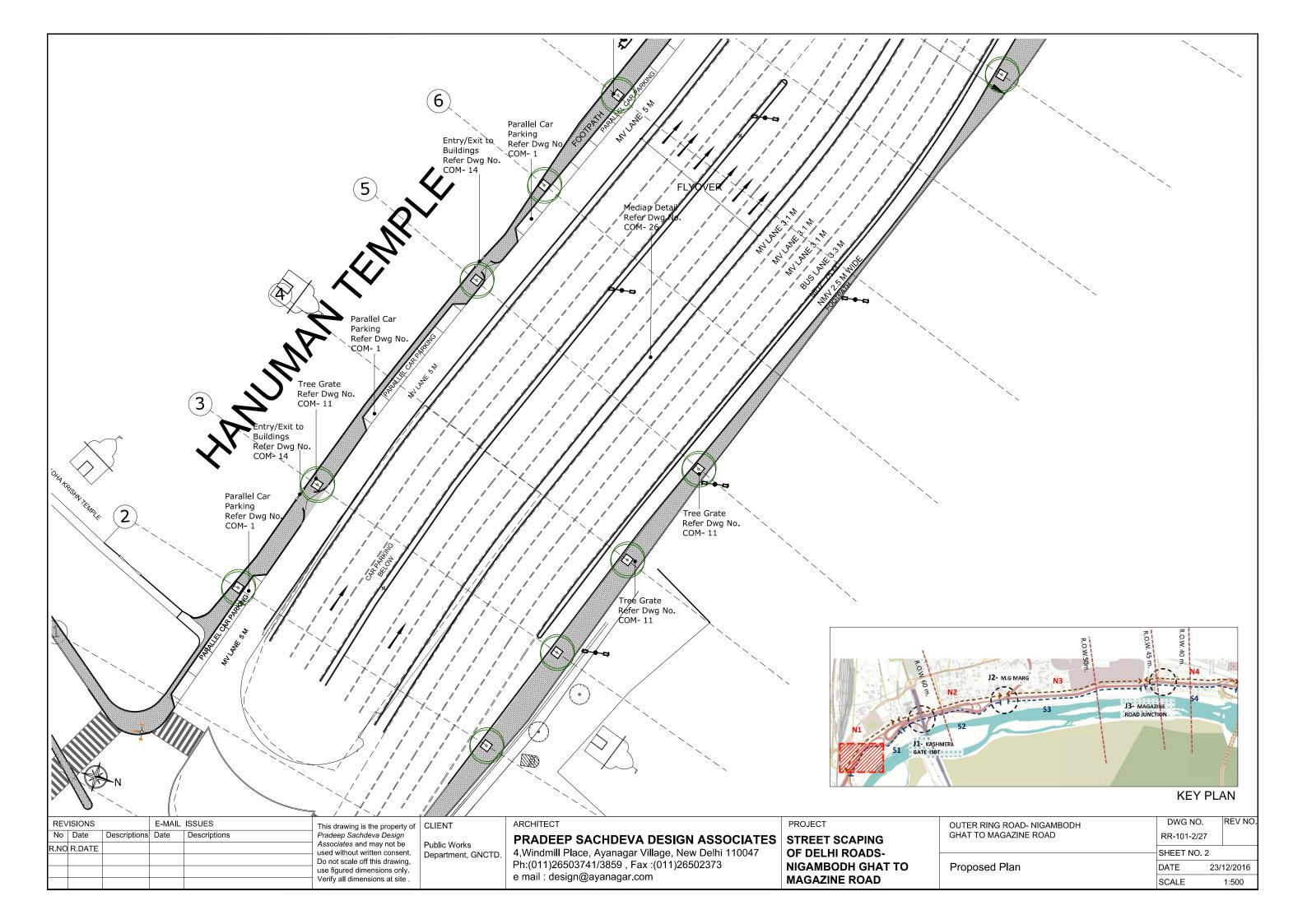


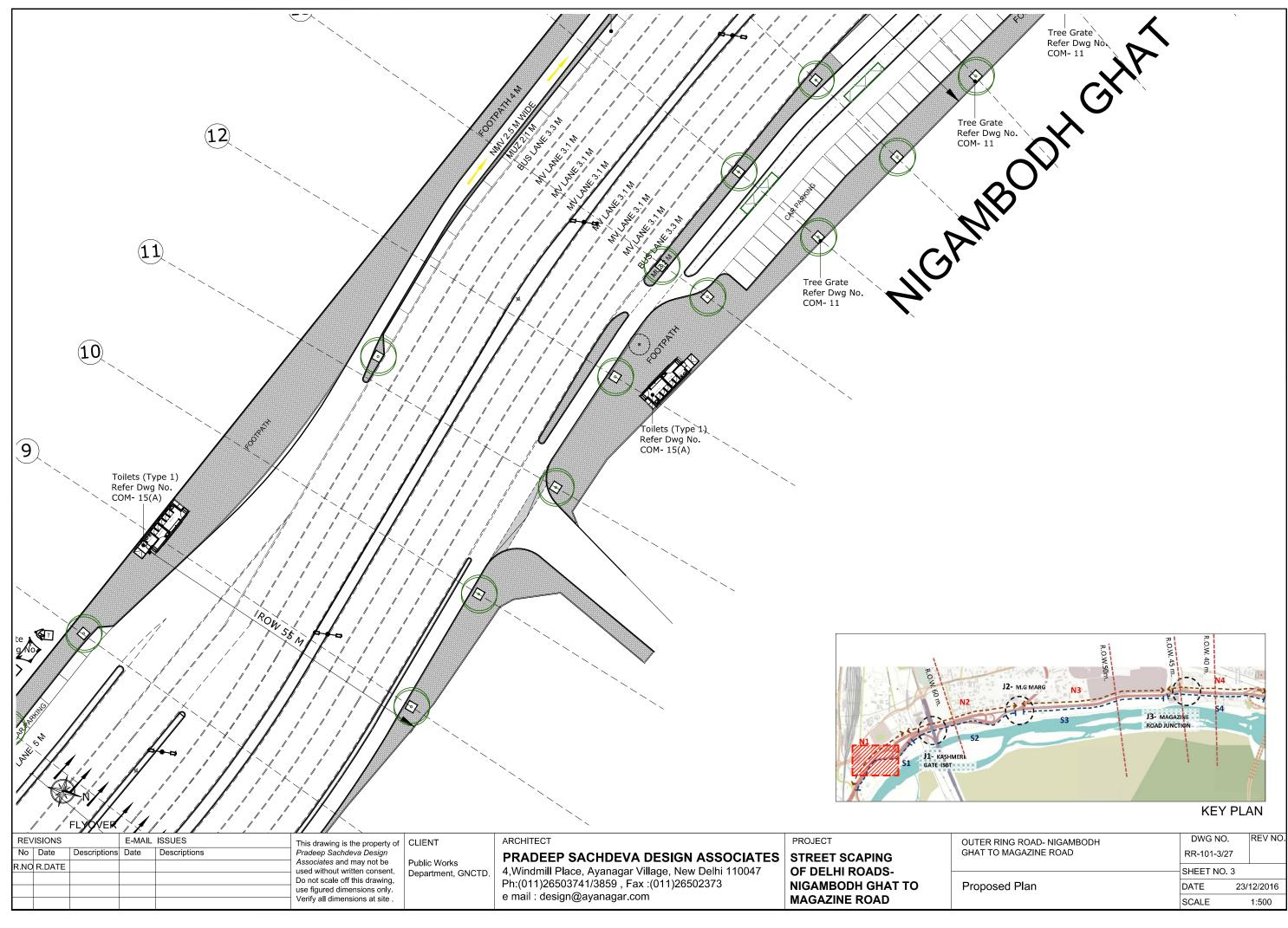
AD- Nigambodh Ghat to Magazine Road	DWG NO.	REV NO.	
EE'	RR-102-5/6		
	SHEET NO. 5		
ed Section	DATE 23/	12/2016	
	SCALE AS S	SHOWN	



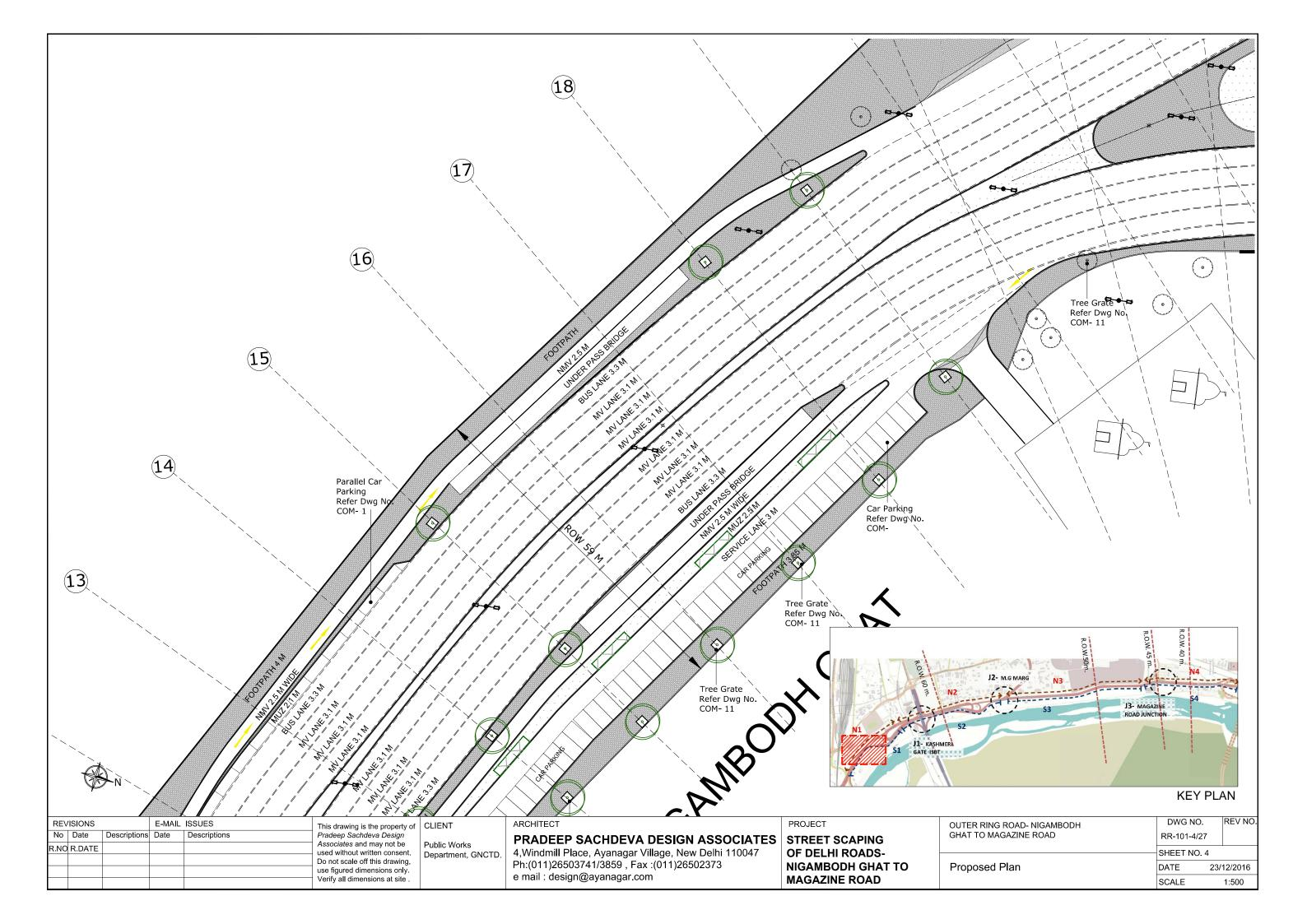


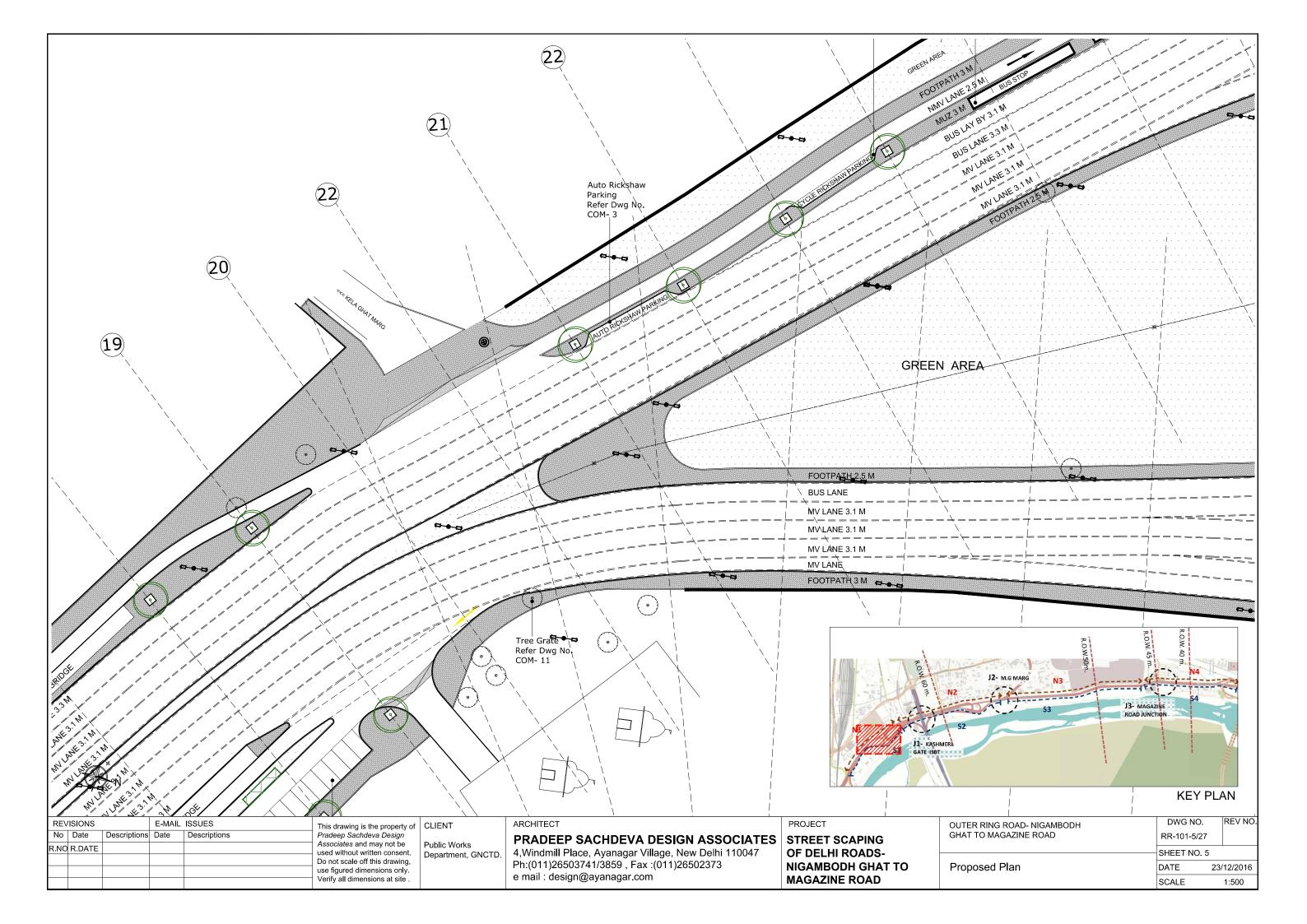
	SHEET NO. 2	
osed Plan	DATE	23/12/2016
	SCALE	1:500

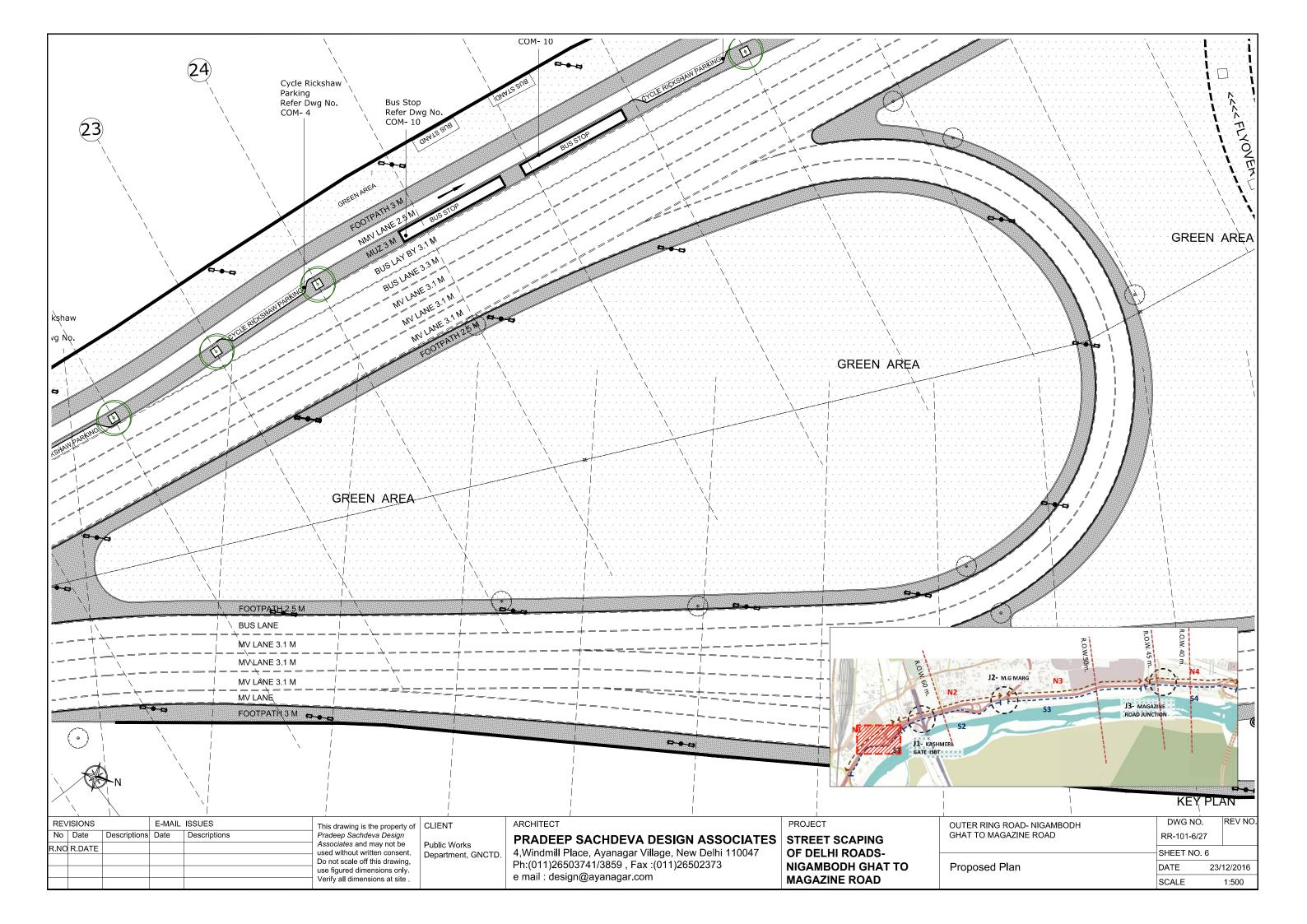


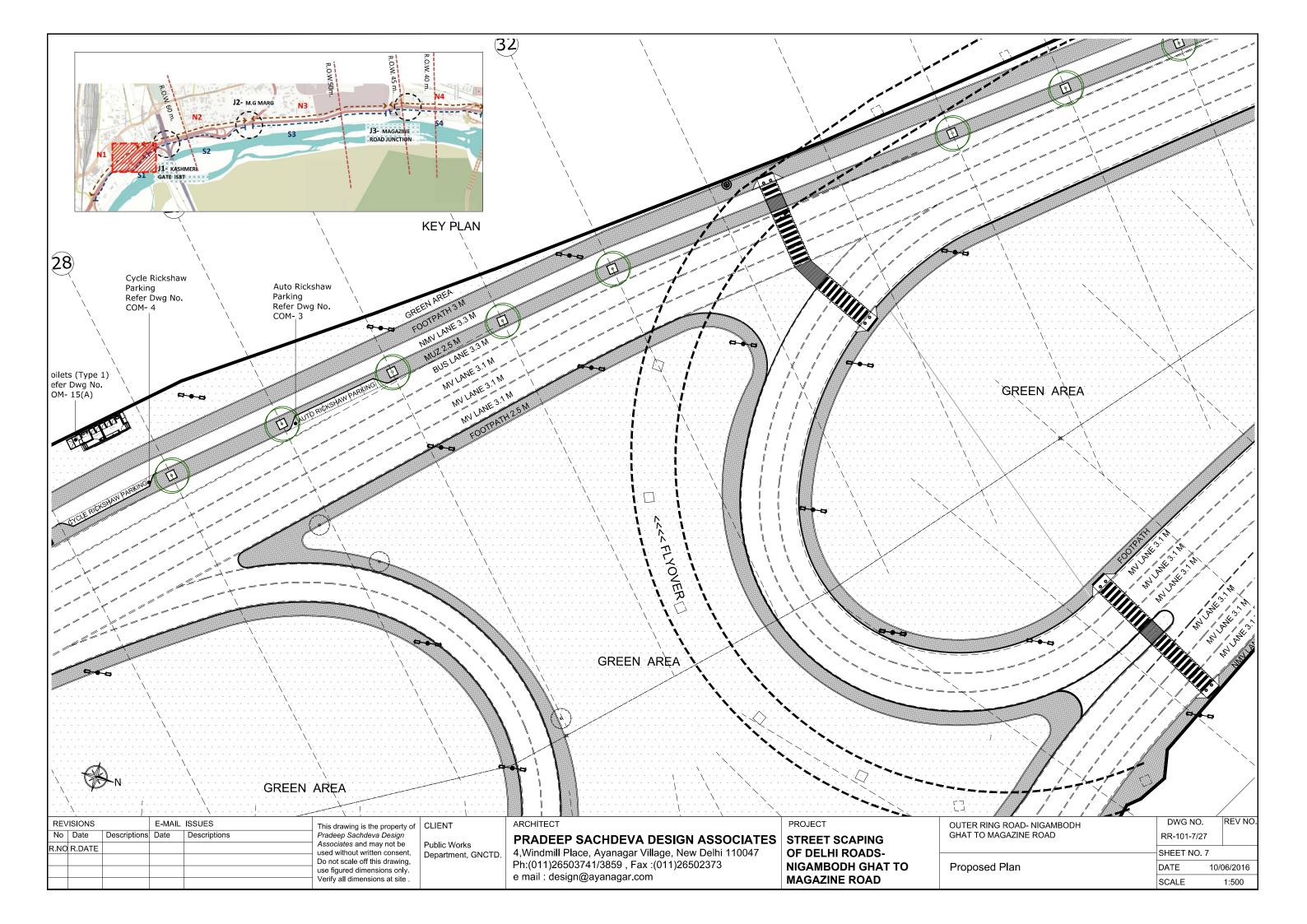


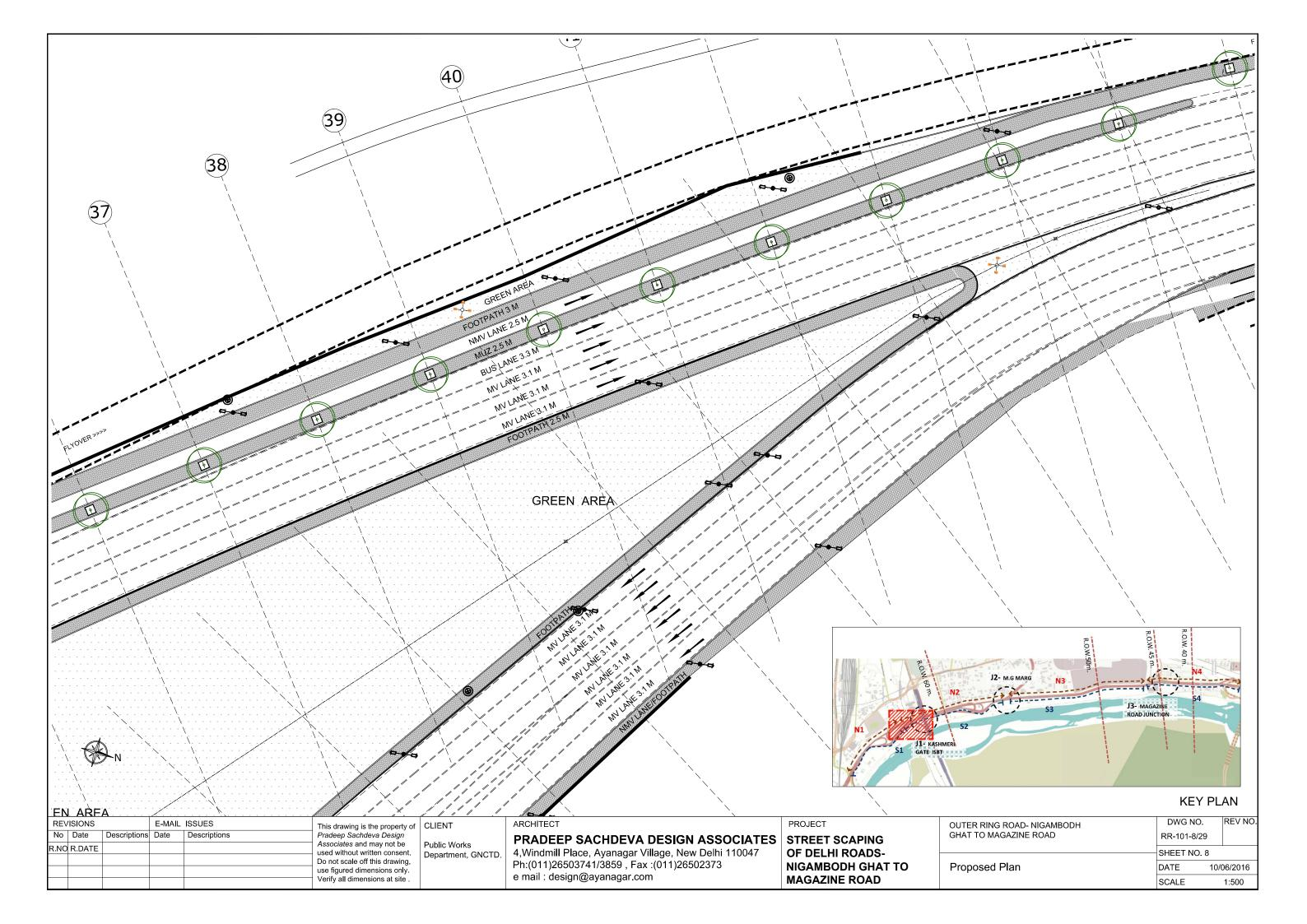
	SHEET NO. 3	
ed Plan	DATE	23/12/2016
	SCALE	1:500

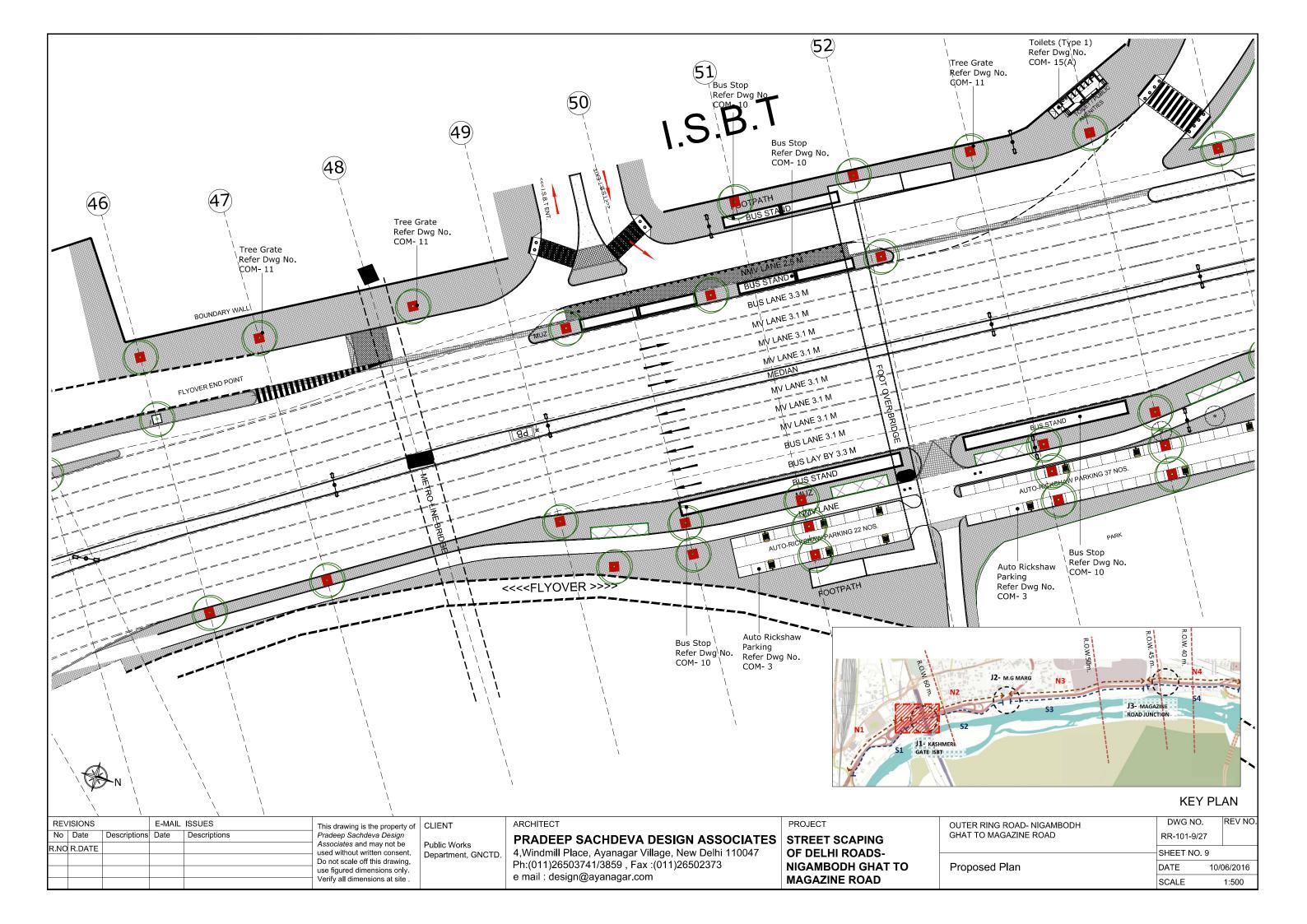


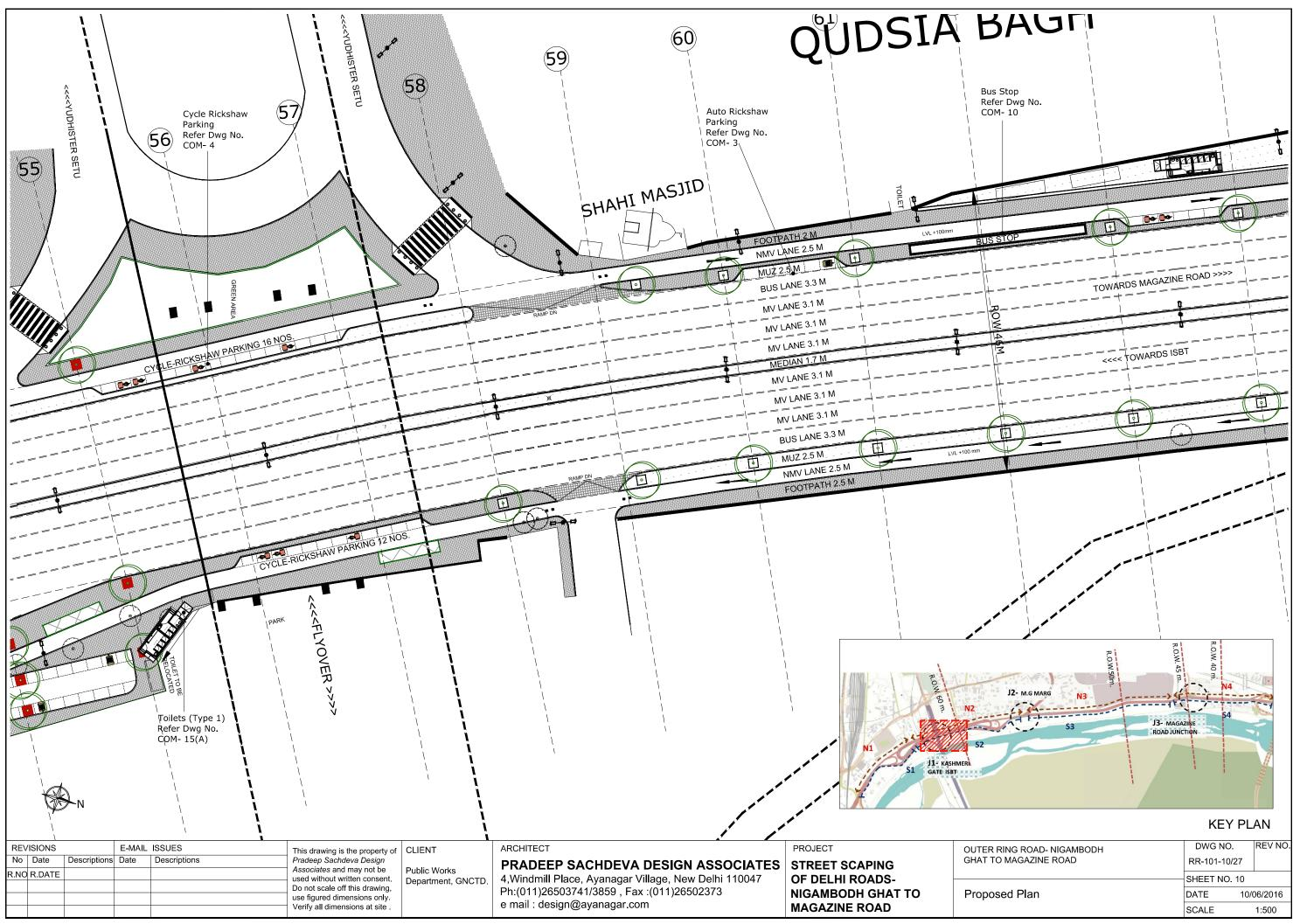




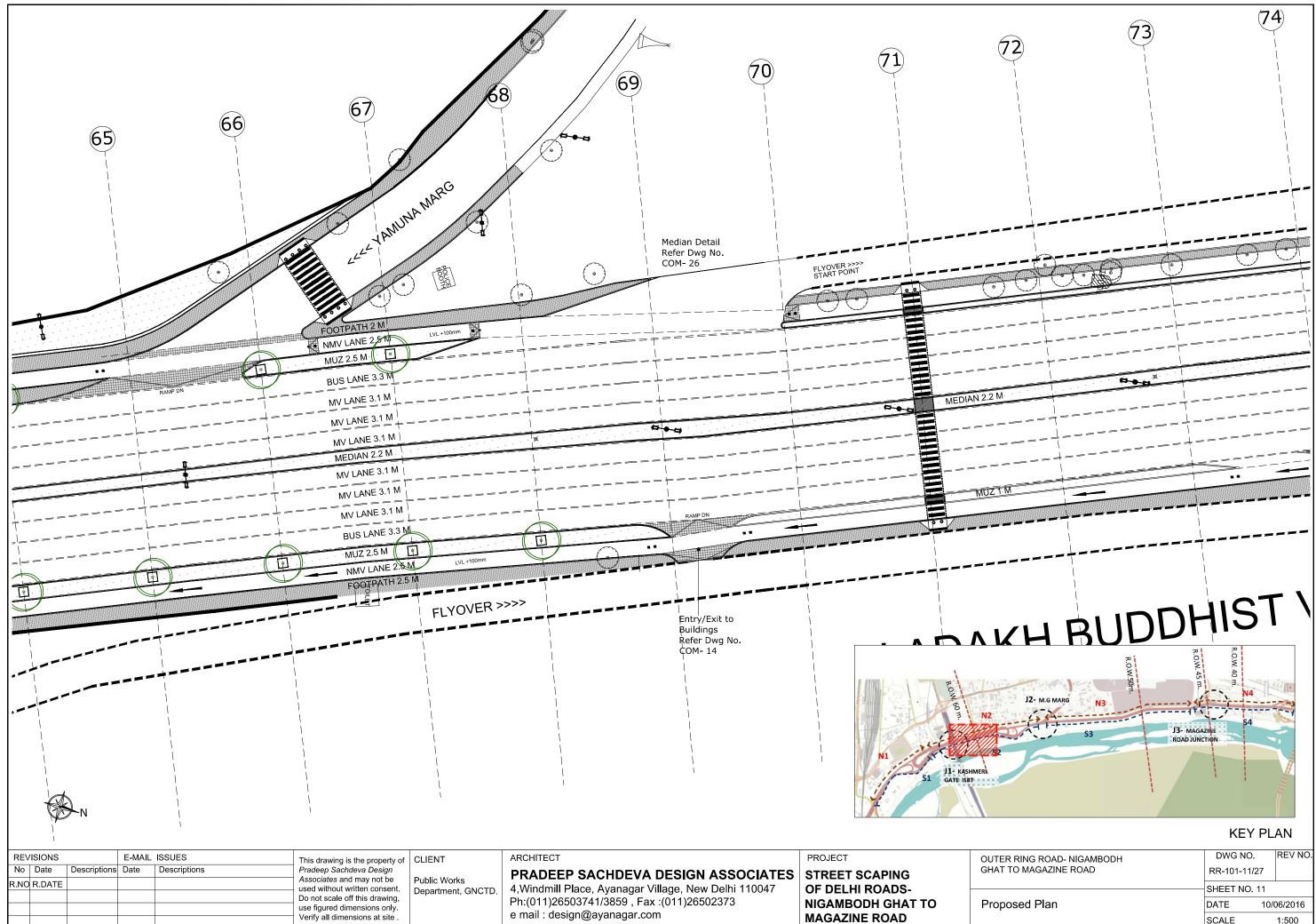




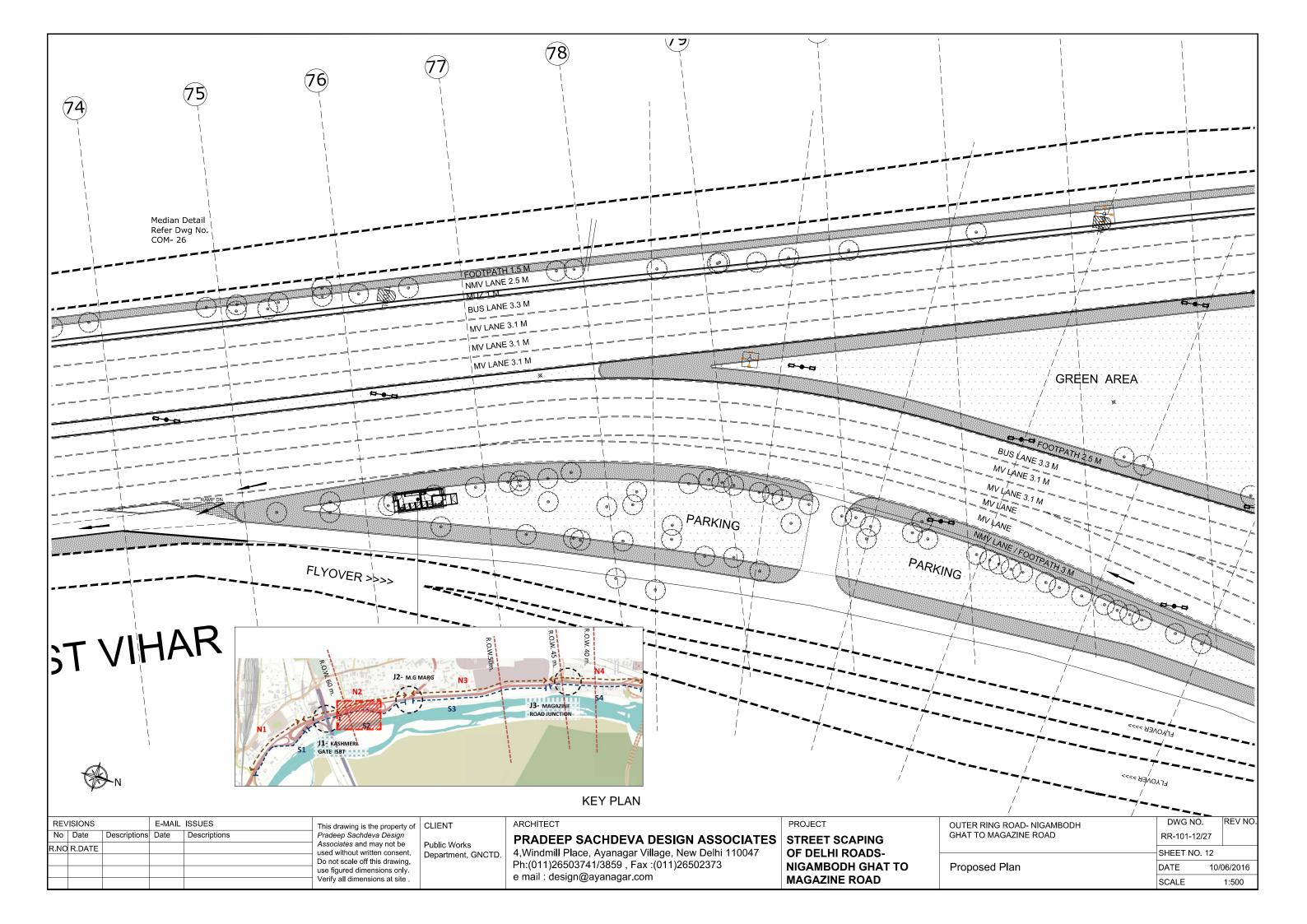


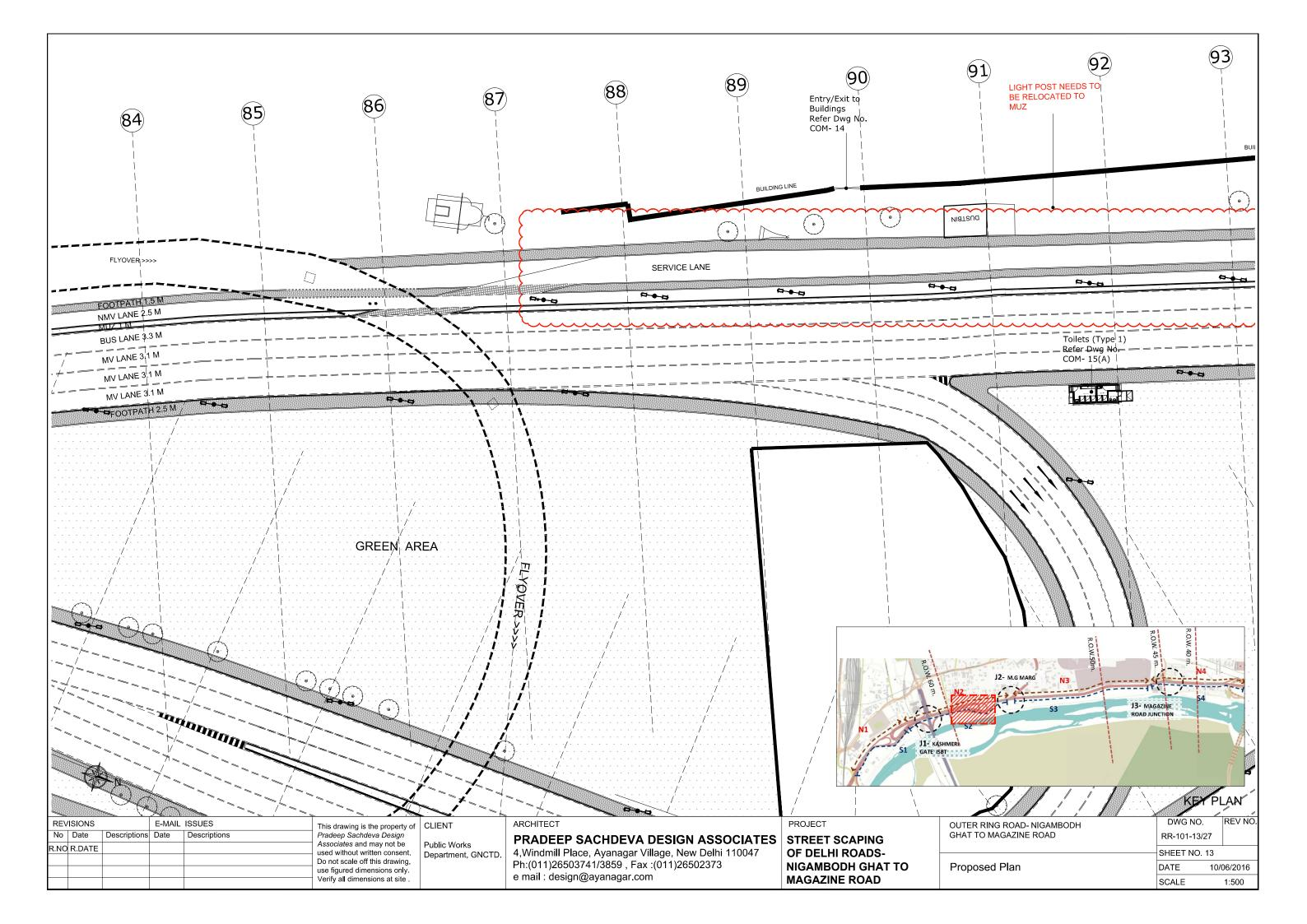


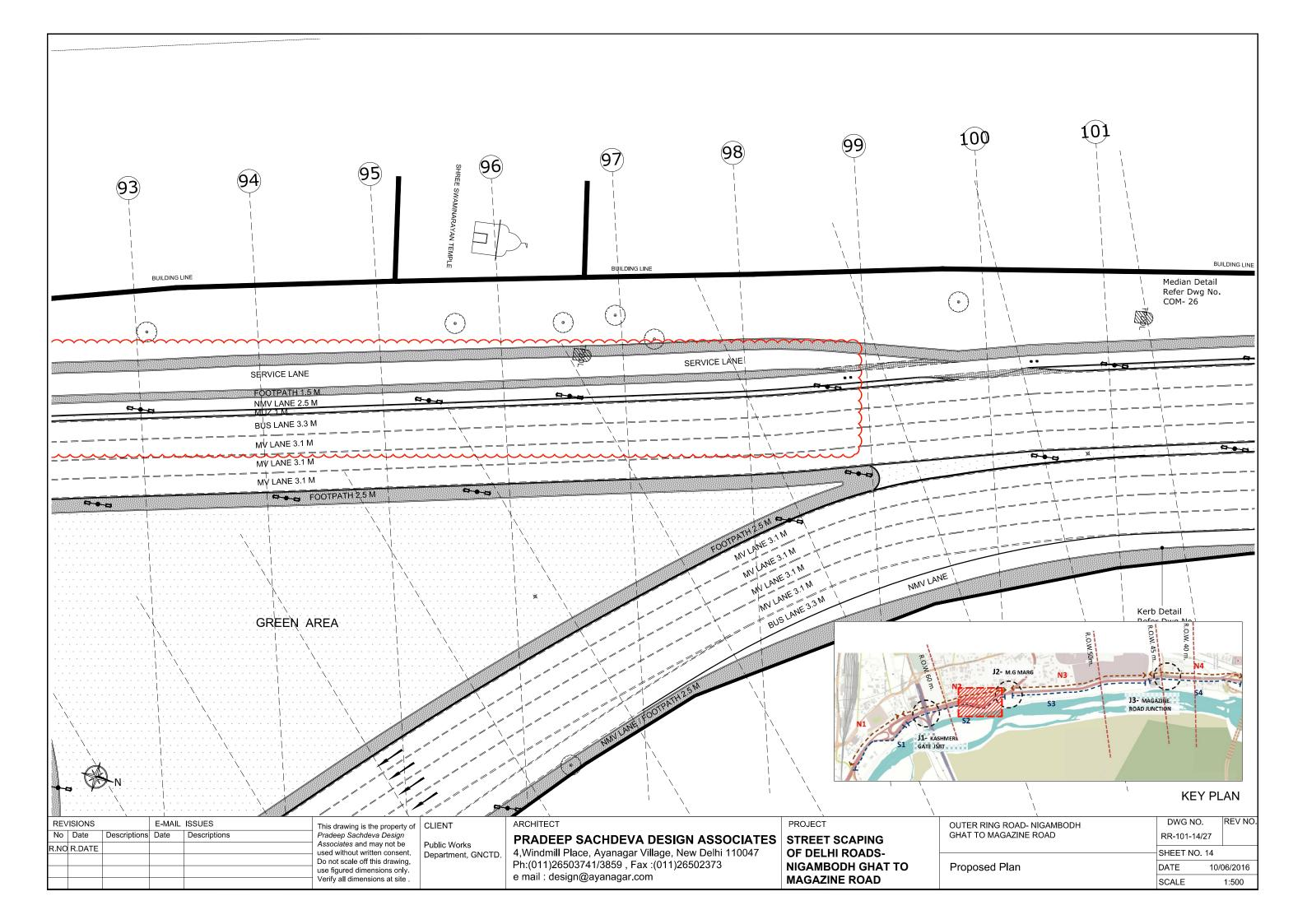
MAGAZINE ROAD	RR-101-10/27	
	SHEET NO. 10	
ed Plan	DATE 10/	/06/2016
	SCALE	1:500

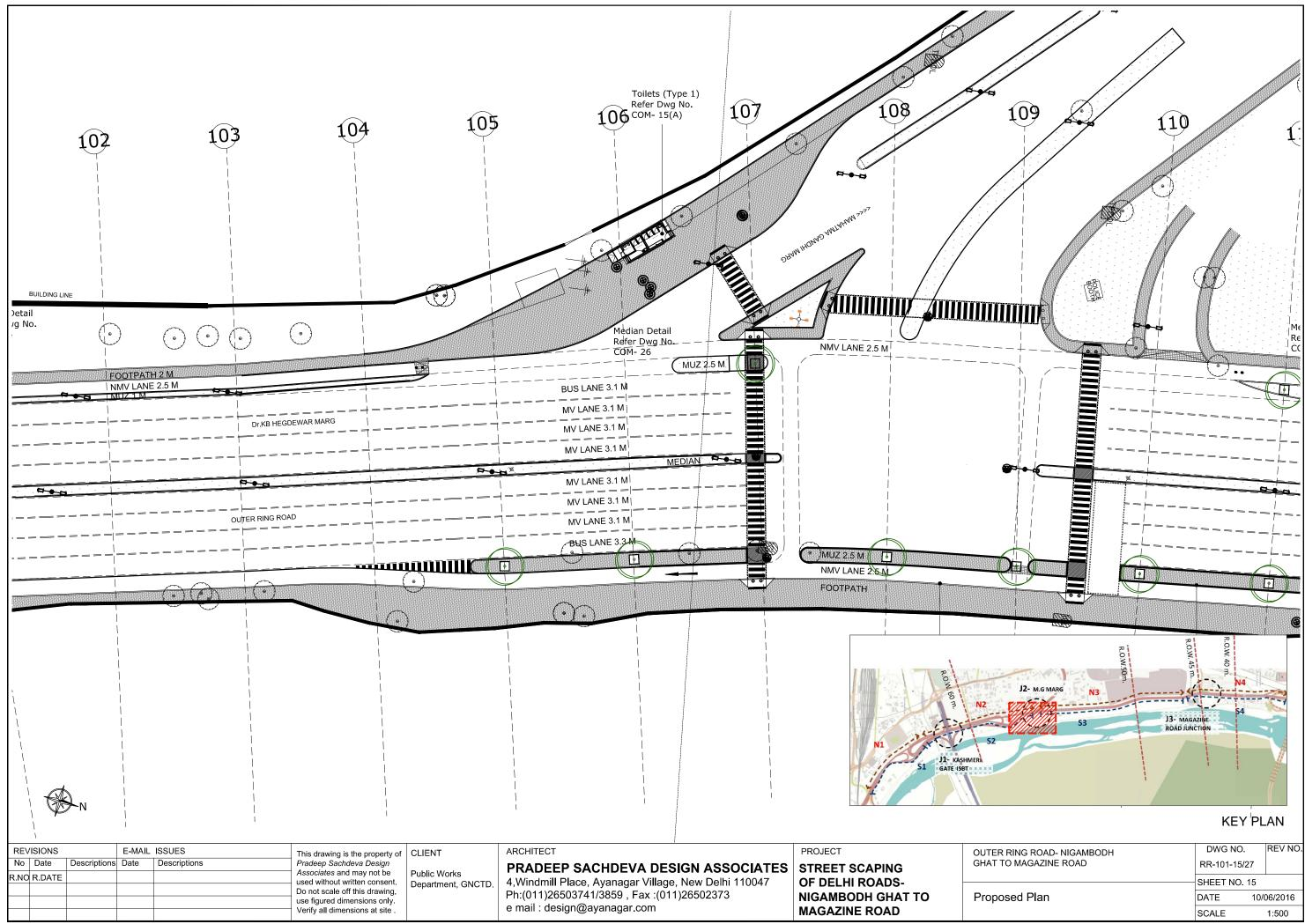


MAGAZINE ROAD	RR-101-11/27	
SHEET NO. 11		
ed Plan	DATE 10	)/06/2016
	SCALE	1:500

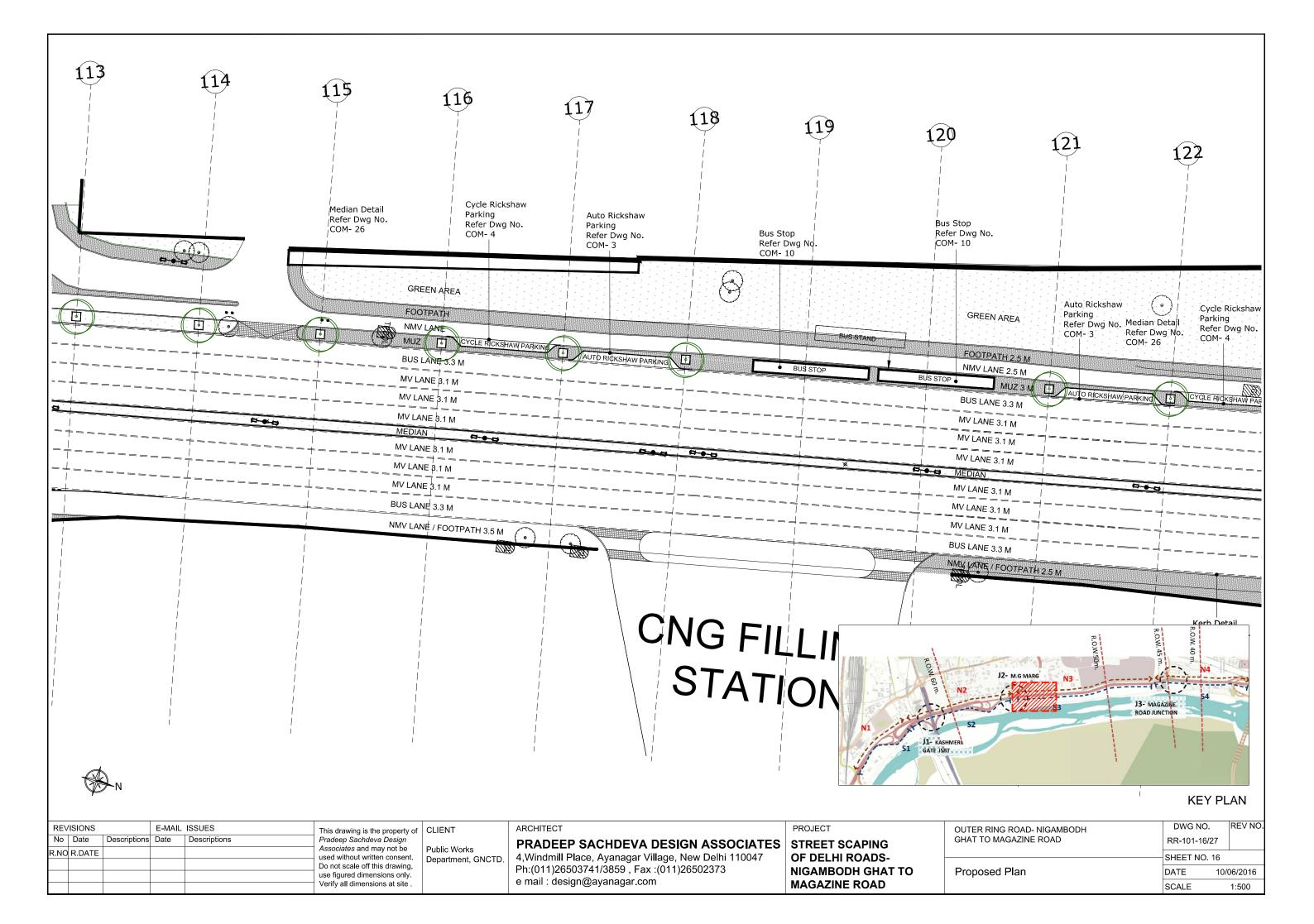


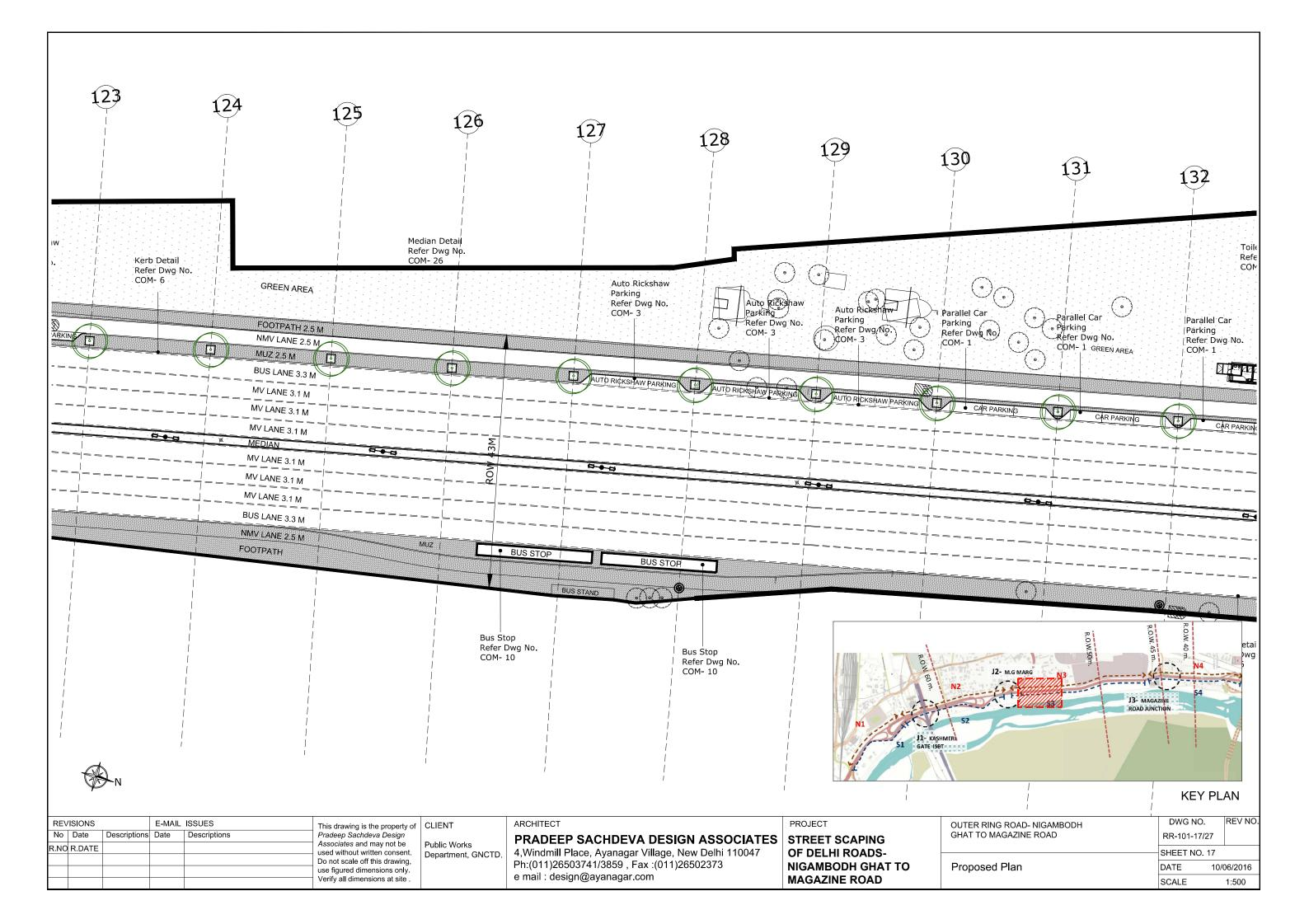


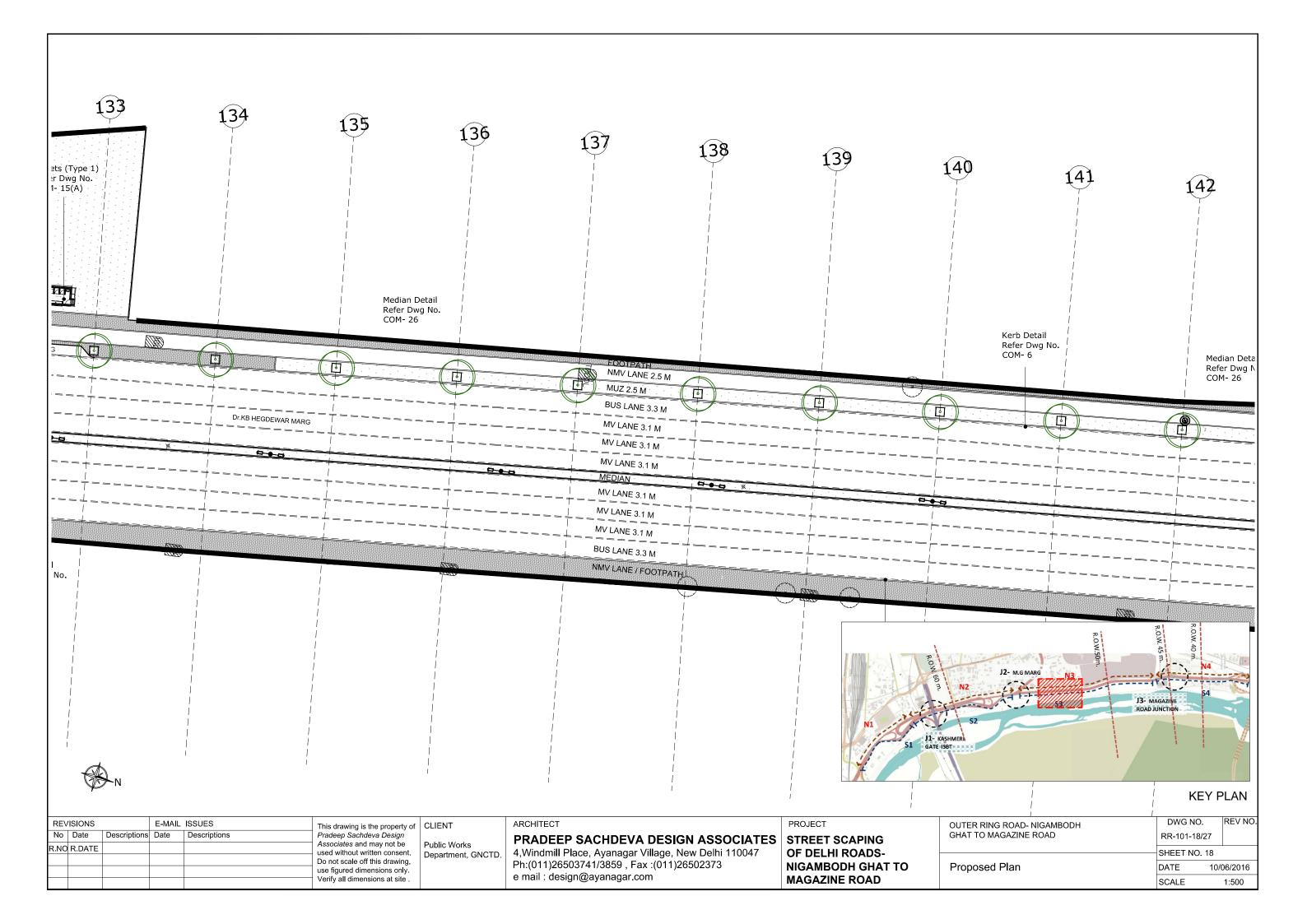


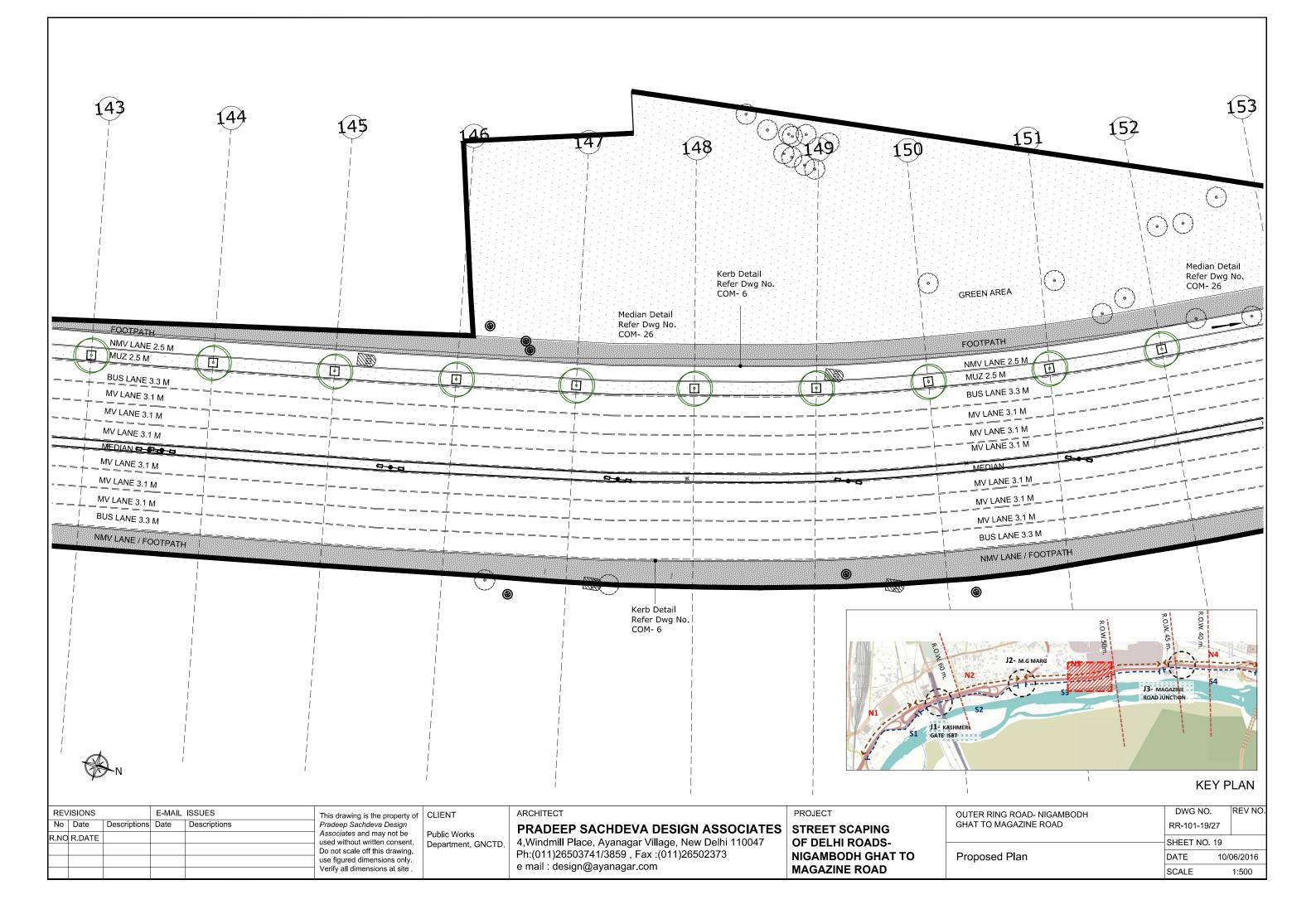


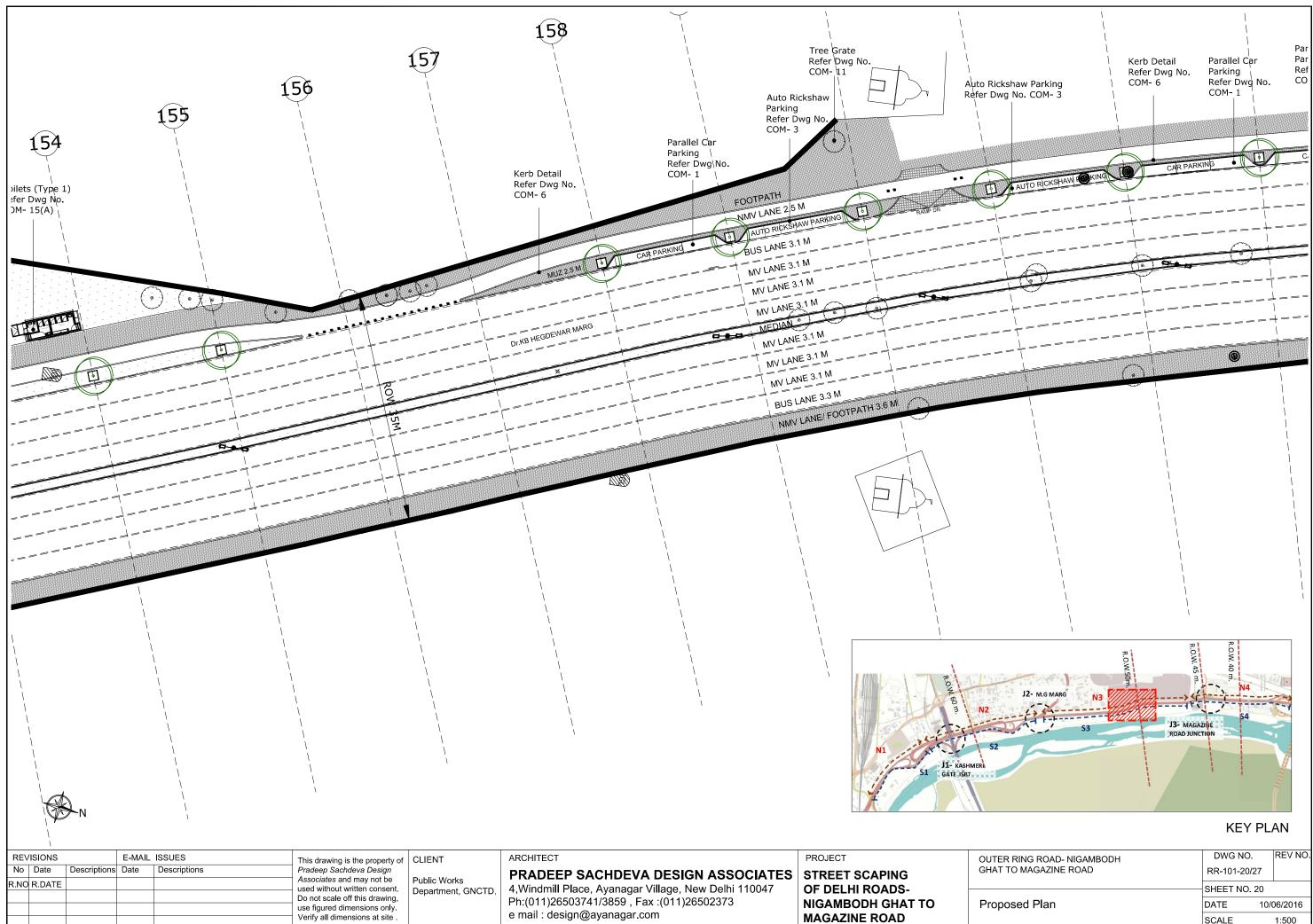
	Tart for for	
	SHEET NO. 15	
ed Plan	DATE 10	/06/2016
	SCALE	1:500



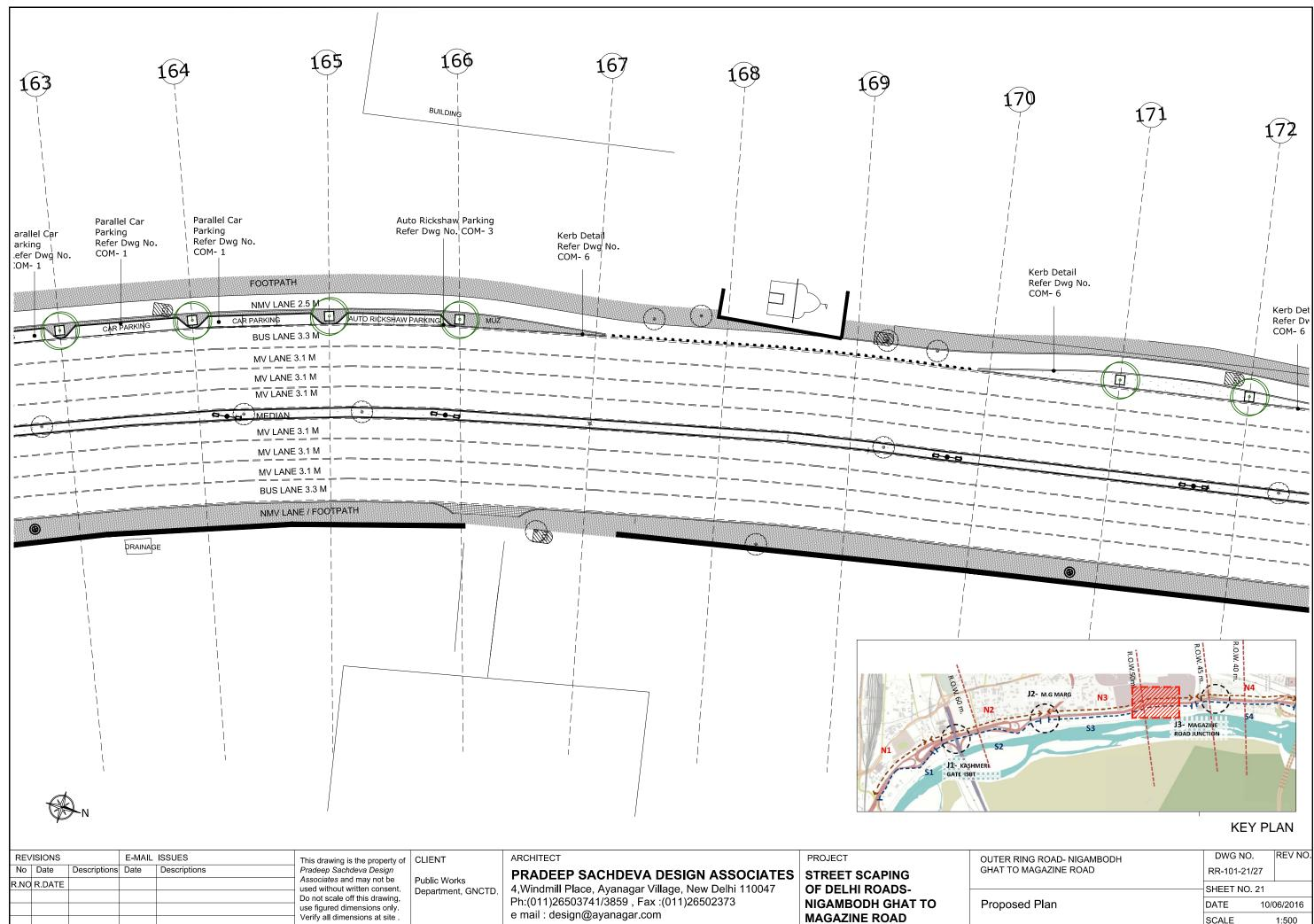








SHEET NO. 2	0
 	10/06/2016
SCALE	1:500



MAGAZINE ROAD	RR-101-21/27		
	SHEET NO. 21		
ed Plan	DATE 10/	06/2016	
	SCALE	1:500	

